Environmental Protection (Darling Range Bauxite Mining Proposals) Exemption Order 2023

Alcoa Monthly Report
Clause 10

March 2024



Monthly Reporting Dashboard – Page 1




Section 1 - Clause 6 **Drainage Incidents**

Drainage Incidents		Turbidity Data			
Site	No. Events (Mar-24)	Site	No. Active Monitors	No. Events (Mar-24)	
Huntly	0	Huntly	8	0	
Willowdale	0	Willowdale	19	0	
Total	0	Total	27	0	

· Alcoa has provided the raw turbidity monitoring data to the CEO as required by Clause 10(2)(b) of the Environmental Protection (Darling Range Bauxite Mining Proposals) Exemption Order 2023. Publication of the raw data has been deferred.

Section 2 – Clause 10 2(c) (i) Production and Exploration Summary Production (HUN and WDL) Limit Status (Mar-24) **Production Tonnes Huntly** 2.1 5.7 **Production Tonnes Willowdale** 0.9 2.5 **Total Bauxite Production Tonnes** 3.0 8.2 **38 MT Exploration** Limit Status (Mar-24) **Total Exploration Holes** 8,102



Section 3 Clause 10 2(c) (i) and Clause 10 2(c) (iii) **Activities Summary and Forecast**

	March 2024		April 2024		May 2024				
Area	*Cleared	Stabilised	Seeded	*Clearing	Stabilised	Seeded	*Clearing	Stabilised	Seeded
Huntly									
Total HUN Mine Disturbance Footprint (ha)	0	40.8	120.2	0	6.6	144.1	0	0	46.3
Willowdale									
Total WDL mine disturbance footprint (ha)	0	0	17.2	0	0	40.0	0	0	29.6

Definitions

105,000

22,113

- Cleared disturbance to native vegetation and other flora
- Stabilised

 in relation to an area that has been disturbed, means carry out landscaping, ripping and other appropriate operations to prevent erosion of sediment, promote infiltration and manage surface water runoff
- · Seeded landform established and seeding complete

March 2024

^{*} Clearing only considers completed hectares

Monthly Reporting Dashboard – Page 2

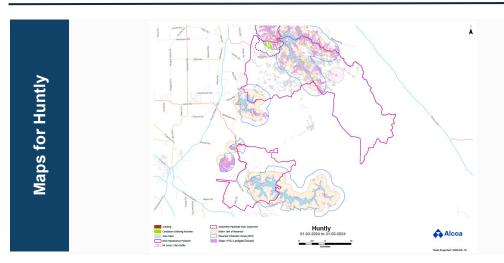


Section 4 – Clause 2(c) (ii)
Activities Ceased during the Period for Huntly

Avos	March 2024				
Area	Haul Roads ^(a)	Infrastructure (b)	Mining		
Within 1km Reservoir (ha)	3.6	0	6.5		
Serpentine Pipehead Dam Catchment (ha)	8.4	0	89.1		
Within RPZ and >16% average slope (ha)	0	0	0		
Within 10m of BC nesting/significant trees (ha)	0	0	0		

Definitions

- (a) Haul roads includes road infrastructure
- **(b)** Infrastructure Includes drainage control, mining and monitoring infrastructure



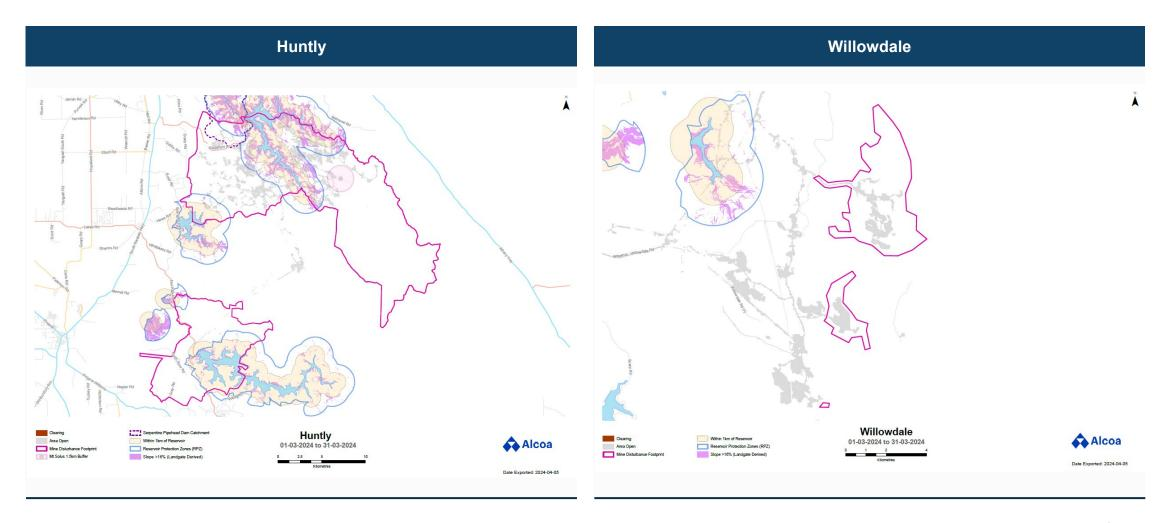
Maps for Willowdale

Cessation of mining activities in the above-mentioned areas is not applicable to the Willowdale mine

March 2024

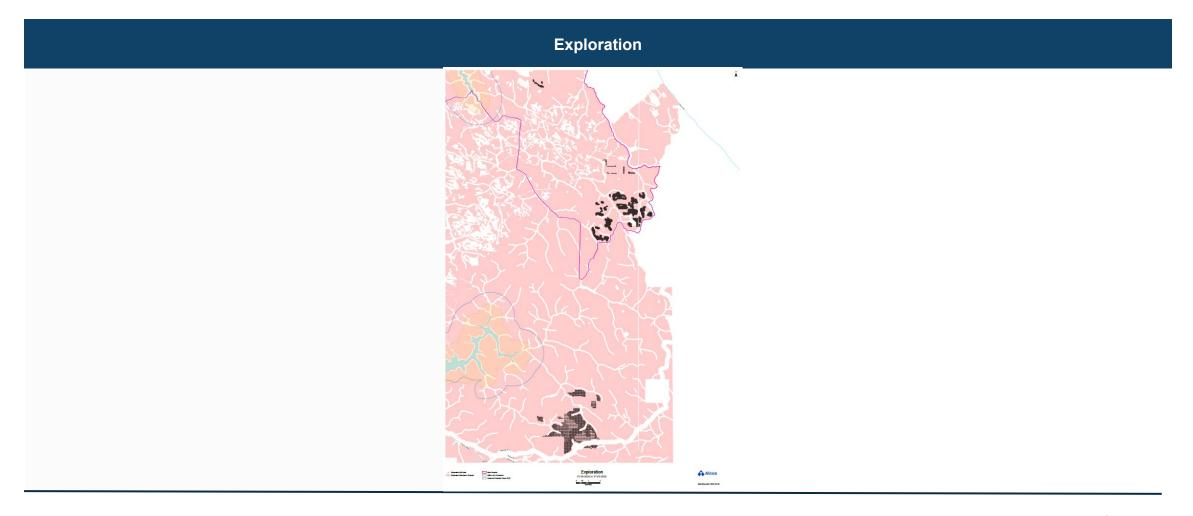
Appendix A – Monitoring Results

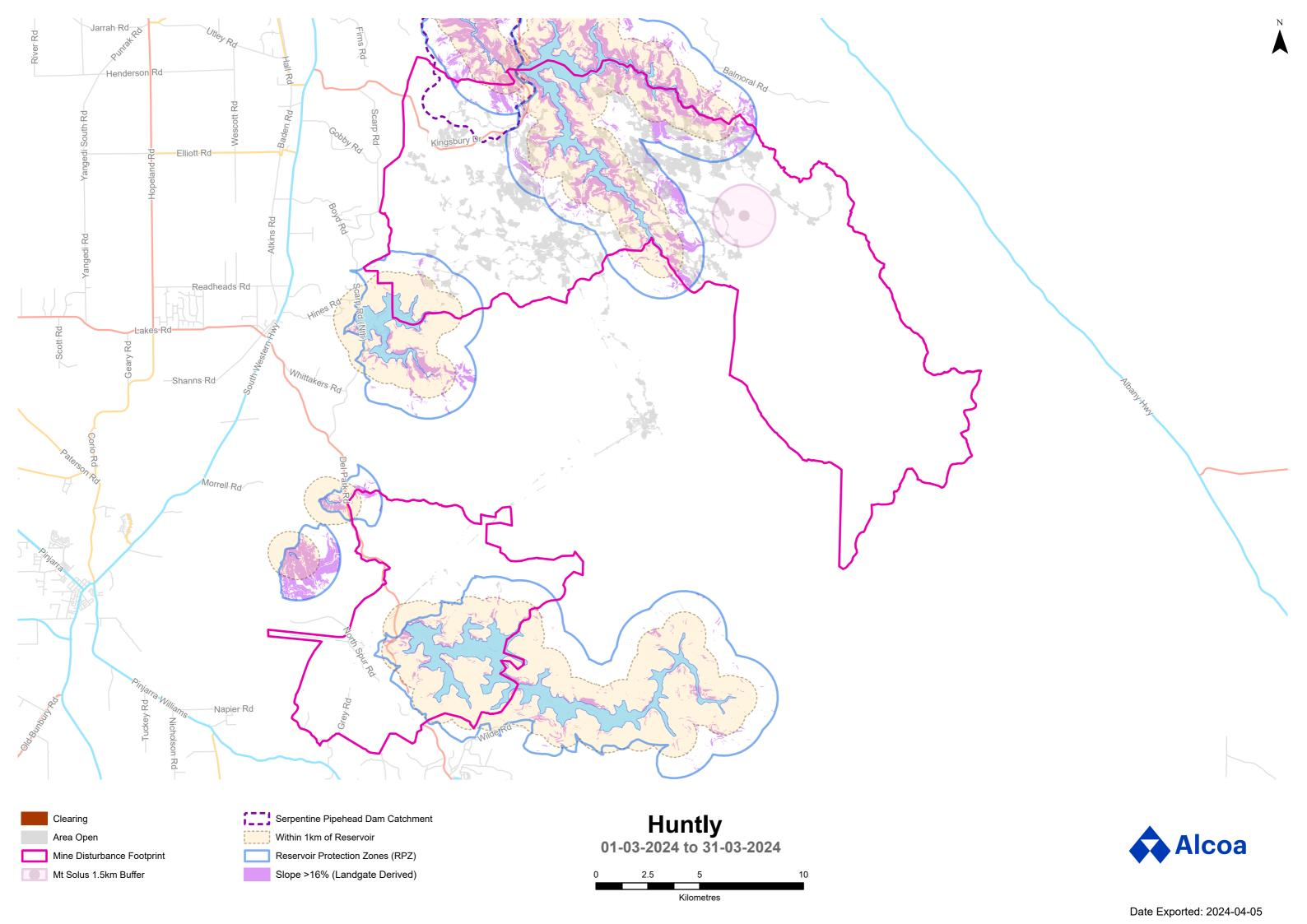




Appendix A – Monitoring Results









Willowdale

01-03-2024 to 31-03-2024

Within 1km of Reservoir

Reservoir Protection Zones (RPZ)
Slope >16% (Landgate Derived)

Area Open

Mine Disturbance Footprint

Alcoa

Date Exported: 2024-04-05

